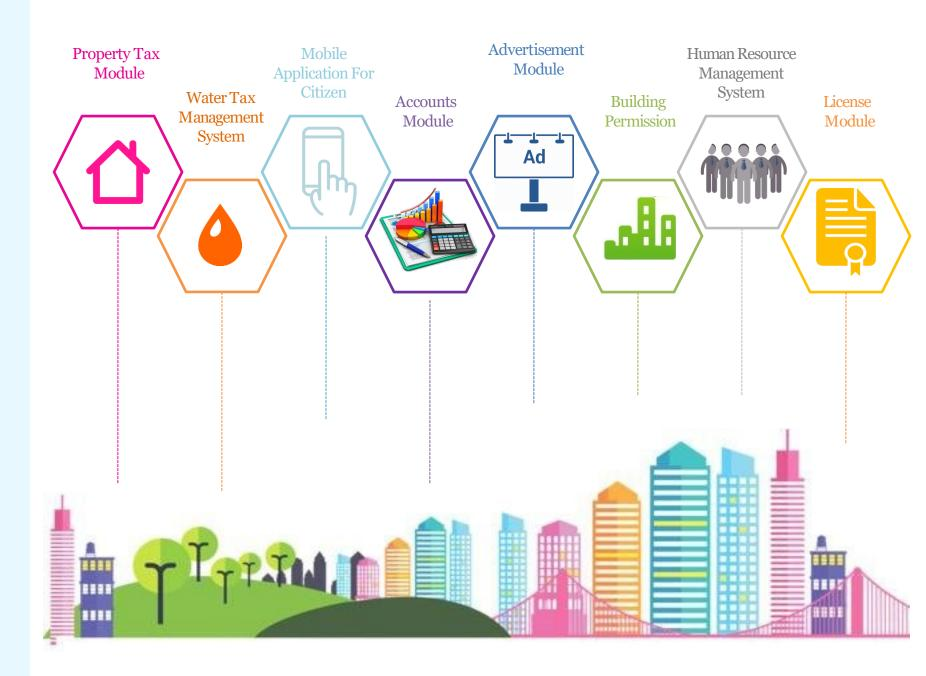
ERP SOLUTION- Urban Local Bodies



Presented By



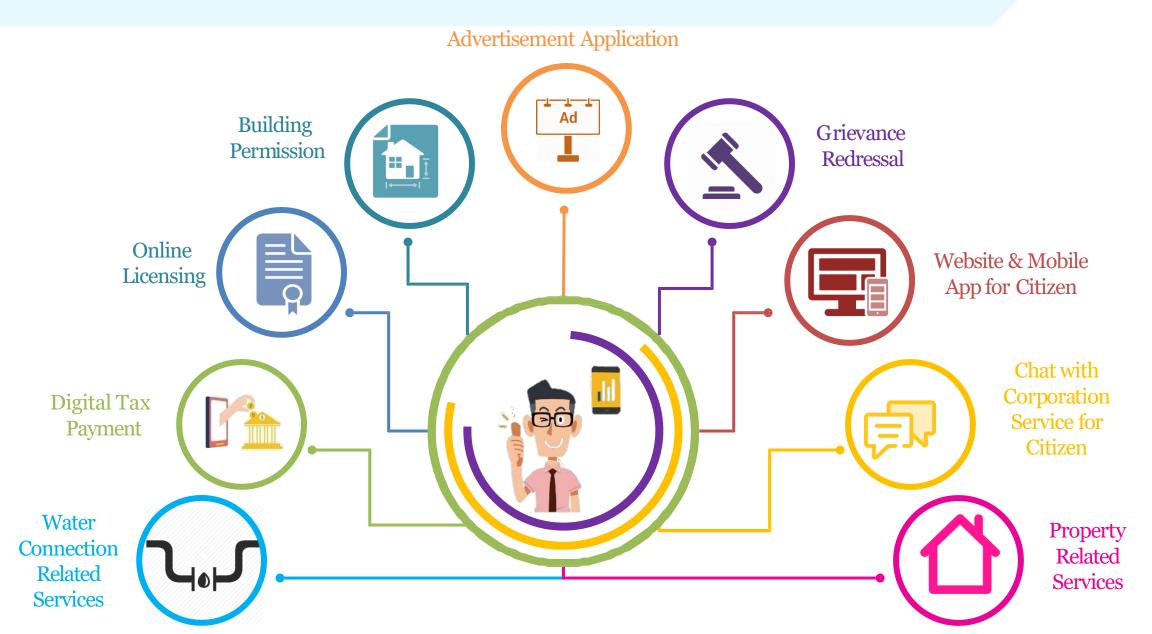
ERP Modules



QR code Property Web Portal Survey Module Govt. Project Monitoring Solid Waste GIS Module System Management Module TIT

ERP Modules

Benefits to Citizen



Benefits to Government



Implementation of System Reduces Costs of Running a Government

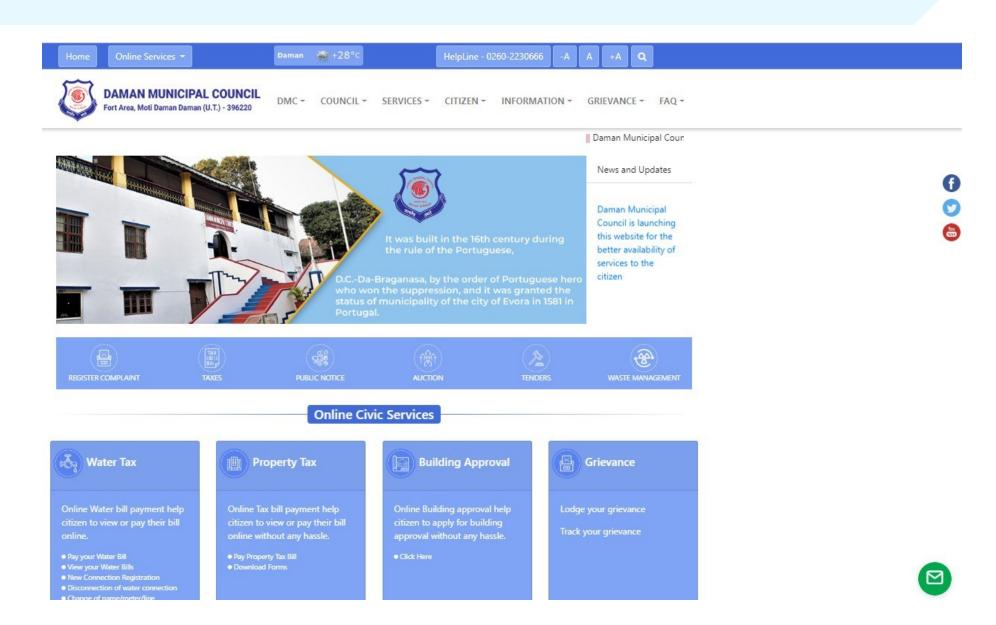
With system, paperwork has been made so simple

By establishing centralized point of communication through system, government can achieve high operational efficiency.


The use of system helps make all functions of the organization transparent.

Reduction in time for processing and taking actions on work and reduce the pendency of work.

Website Home Page



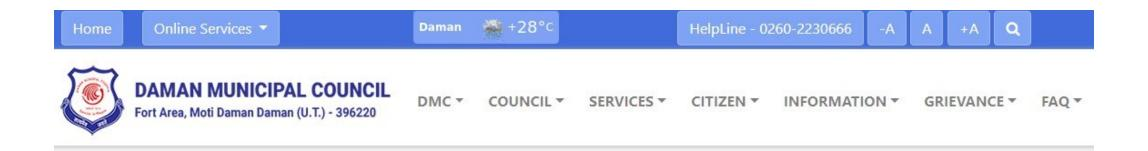
Website Home Page



Mobile Application Hope Page



Grievance Management System



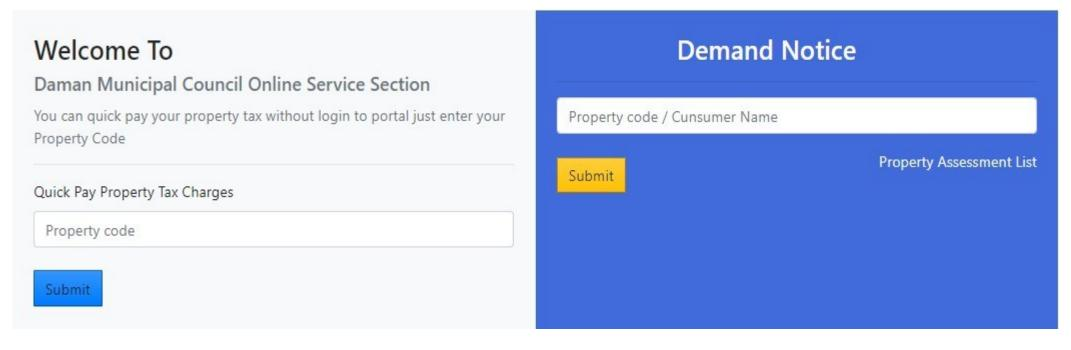




- Citizen can lodge grievance and track the status of it
- Citizens Feedback capturing
- Geo tagged photo can be uploaded

Property Tax Management System





Functions of Property Tax Management System







Assessment & Reassessment



Transfer of **Property**



Owner Name Change



Bill Generation & Collection





Collections



Commercial & Residential Property





SMS & Email Notification



Penalty & Interest Collection



Various Reports



QR Code Based **Property Identification**

- Maintaining **Demand/Collection/Outstanding register**
- Facility to print **special notice**
- Provision to capture objection against the newly registered property

QR code plates



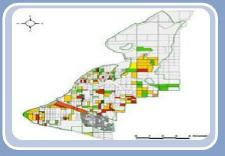
- ☐ 17 digits unique Property id
- Property information can be fetched by scanning the QR code

Property Tax & GIS Integration | Overview



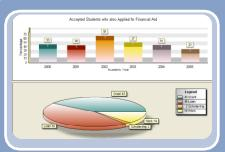
Building Data Inventory

GIS integration can be used to link Property tax data with Building data inventory of the Municipal body. This inventory contains detailed data of each building stored separately for each floor first then within a floor, for each flat. The inventory is kept up-to-date with all changes happening to the property such as splitting, amalgamation, change of use.



Land Use

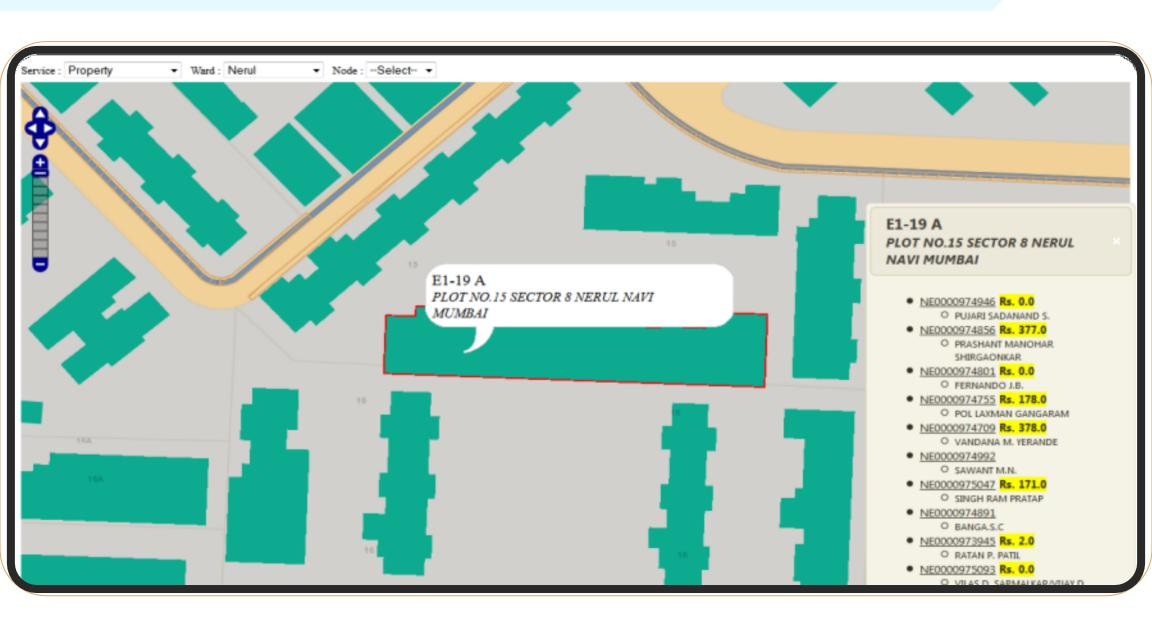
GIS map is used to superimpose current building usage on top of proposed Development Plan (DP) to identify land use violations and enforce usage policies. This helps administration in identifying land use violations and enforcement of usage policies.



Reports and Analytics

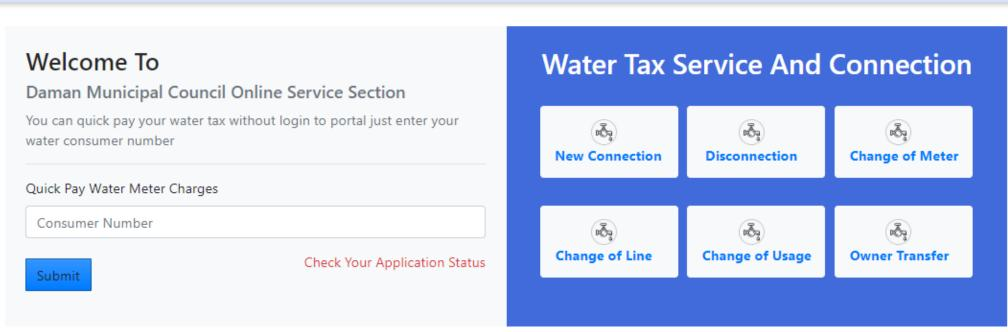
Billing and collection related reports are provided additional option to view data on map so that defaulters are immediately identified and ward-wise performance of recovery can be analysed.

GIS Integration with Property Tax Management



Water tax System





Functions of Water Tax Management System



New Connections



Online Payment



Bill Generation



Disconnection of Line



Pipeline Size Change



Change of Meter



4

Change of Usage from Residential to Commercial.





Owner Transfer





SMS & Email Notification

Human Resource Management System





- ☐ HRMS Functionality : Administration of
 - Performs the activities related to Employee administration
 - Employee master
 - Attendance
 - Leave management Application approval and rejection
 - Salary item Allowances and deductions
 - Payroll
 - Reports
- Employee master
 - Employee details
 - Educational details
 - Department and Designation details
 - Salary pay band details



Human Resource Management System

Insights



- Attendance
 - Manual entry and Biometric attendance data Upload
- Leave Management
 - Types of Leaves CL/SL/EL
 - Application through system
 - Approval of the Leave by Authority
- Payroll
 - Attendance Wise Payroll Processing
 - Salary Items master configuration
 - Allowances and deductions





Human Resource Management System | Overview



Fully Online

Automation of the HR and payroll processes for efficient processing of monthly payroll. Definition of an employee record, with assignment of a role to each employee. Role history for an employee is maintained. Salary computation, with provision of formulas for calculation of each head.



Real-time Availability of the information

Employee Portal for real-time availability of salary, benefits (e.g. GPF), leaves etc. Automatic calculation and generation of a standard pay slip, including multiple pay slip printing.



MIS: Salary summary by department

Regulatory: PF, gratuity reports.

Shops & Establishment License System

Home Online Services ▼

DAMAN MUNICIPAL COUNCIL
Fort Area, Moti Daman Daman (U.T.) - 396220





Functions of Shops and Establishment License



Online License Application



Online Payment



License Renewal



License Cancellation



License Upload



Download License

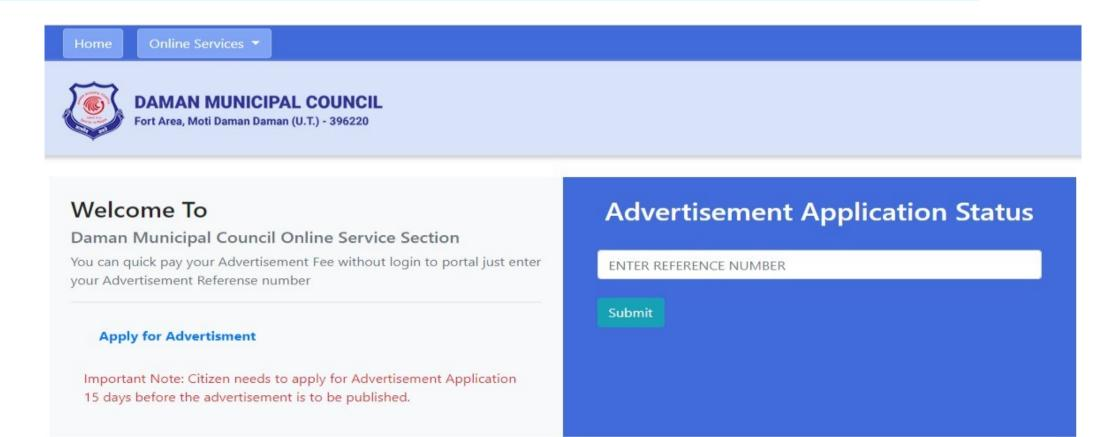


SMS Notification



Penalty Collection

Advertisement System



- Provision to apply for different modes of advertisement
- Download the Advertisement License online

Accounts Management System

Follows guidelines of National Accounting Manuel Classification of ledger as per National Accounting Manuel Report format as per National Accounting Manuel Account code master, vendor master Collection of all types of receipts Tracking of bills through system Automation of deposit slip

Thank You!!!